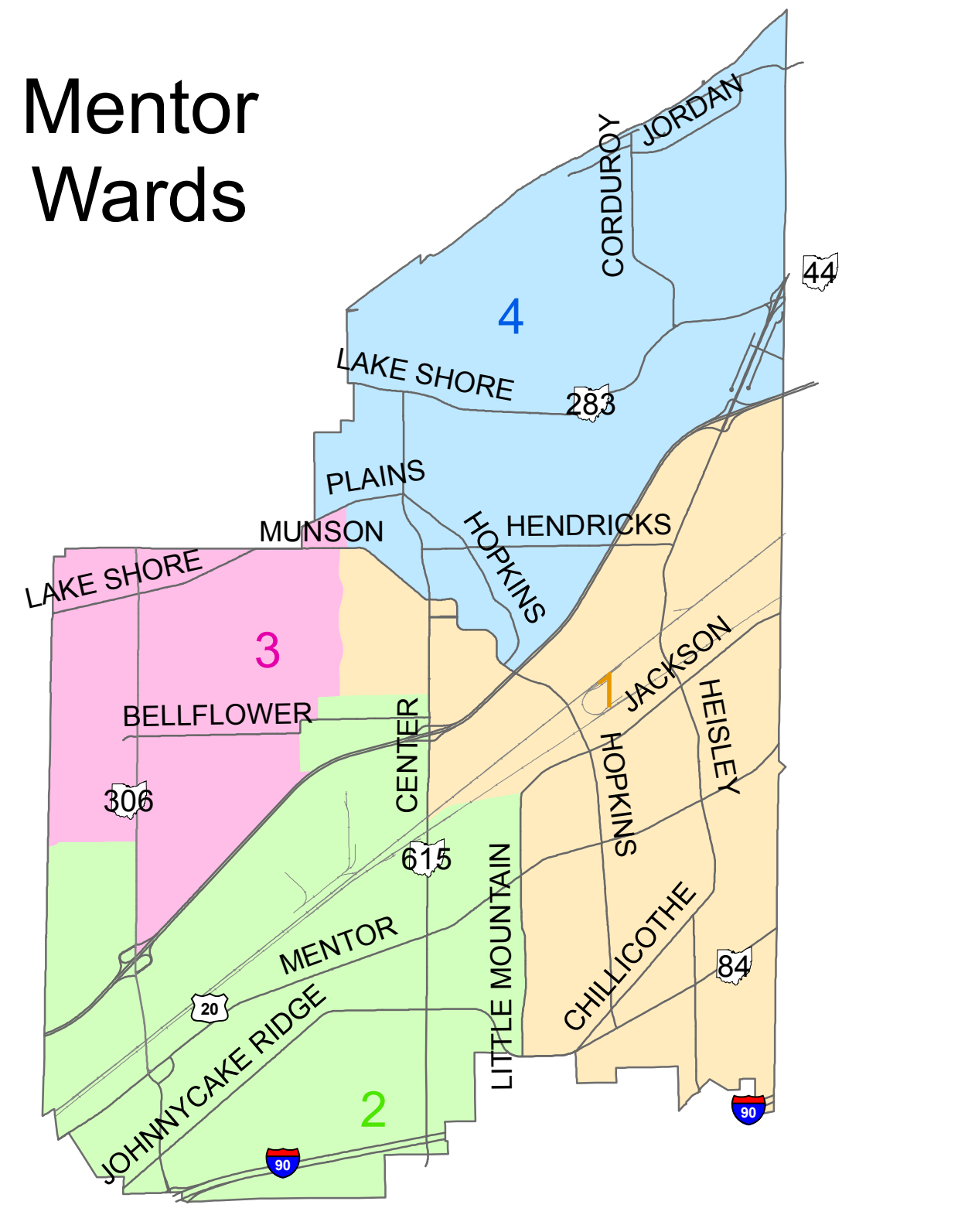
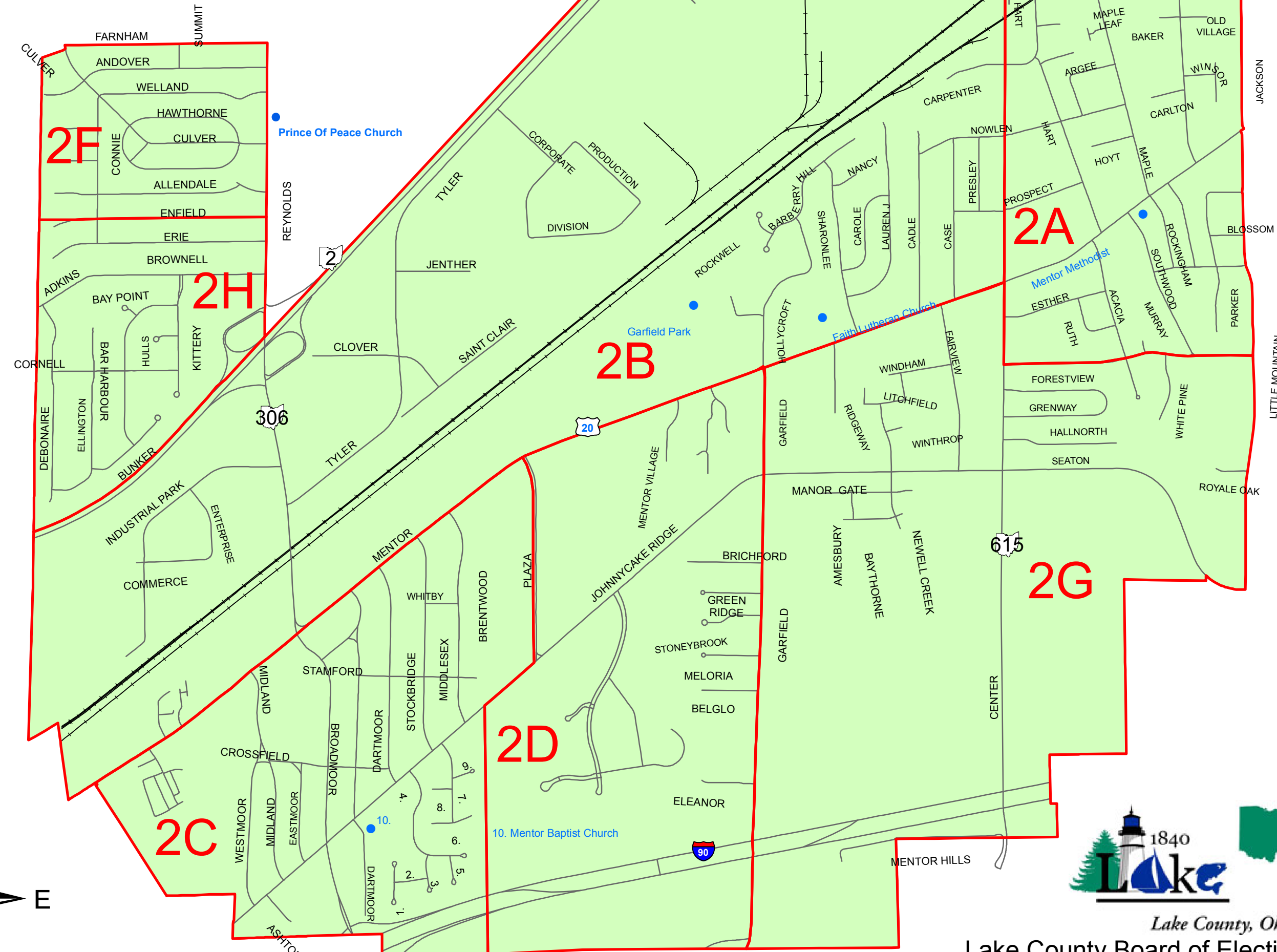


## Mentor Wards



2A Mentor Methodist	8600 Mentor Ave
2B Garfield Park	7967 Mentor Ave
2C Mentor Baptist Church	7500 Johncake Ridge
2D Mentor Baptist Church	7500 Johncake Ridge
2E Mentor Fine Arts	6477 Center St.
2F Prince Of Peace	7193 Reynolds Rd
2G Mentor Methodist	8600 Mentor Ave
2H Prince Of Peace	7193 Reynolds Rd

## Mentor City Ward 2

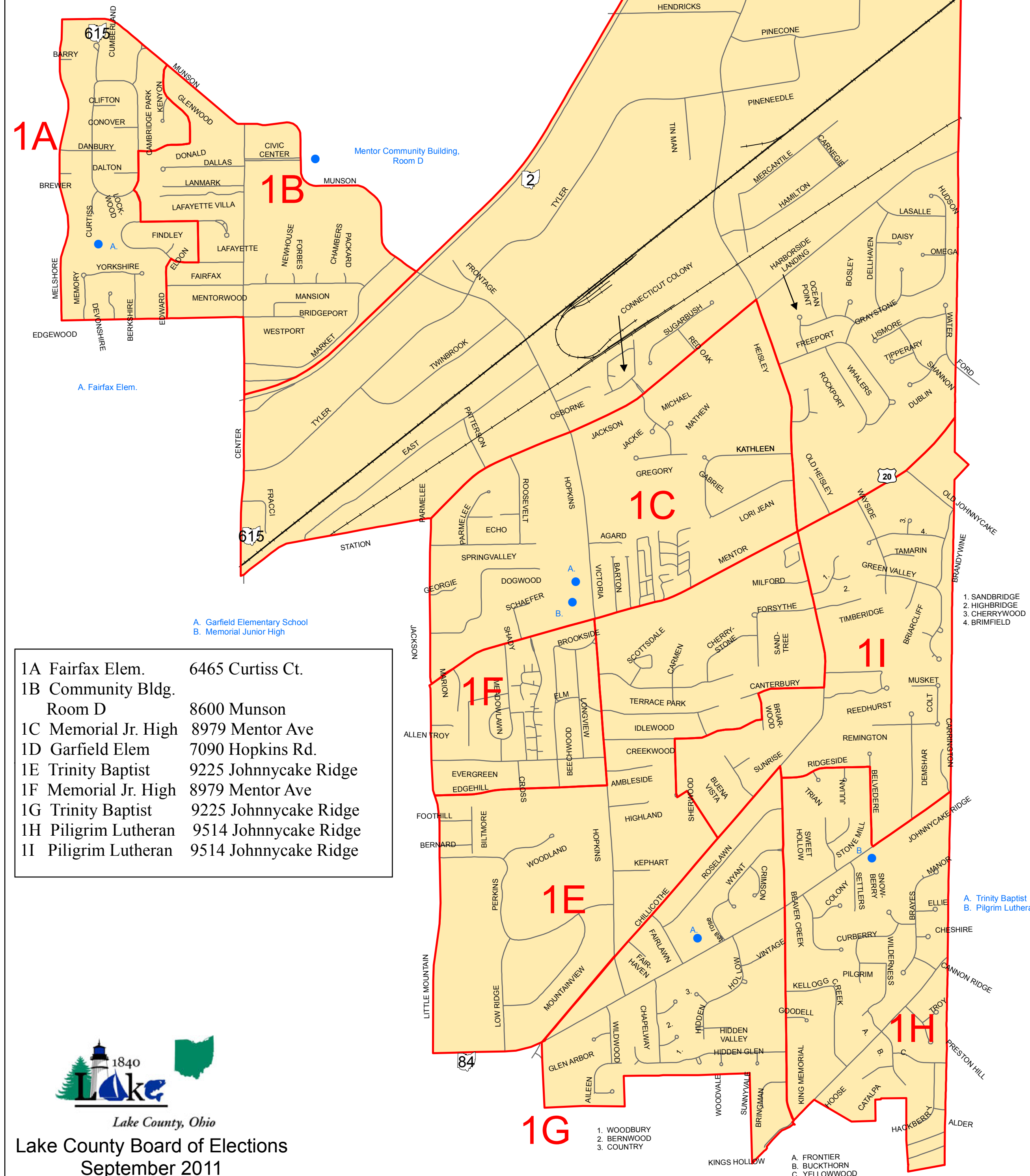


1. PADDOCK 3. BRIDLE 5. STIRRUP 7. FOREST 9. POPLAR  
2. SADDLE 4. STEEPLECHASE 6. SILVER BEECH 8. BASSWOOD 10. Mentor Baptist Church



Lake County, Ohio  
Lake County Board of Elections  
September 2011

## Mentor City Ward 1



1A Fairfax Elem.	6465 Curtiss Ct.
1B Community Bldg. Room D	8600 Munson
1C Memorial Jr. High	8979 Mentor Ave
1D Garfield Elem	7090 Hopkins Rd.
1E Trinity Baptist	9225 Johnnycake Ridge
1F Memorial Jr. High	8979 Mentor Ave
1G Trinity Baptist	9225 Johnnycake Ridge
1H Pilgrim Lutheran	9514 Johnnycake Ridge
1I Pilgrim Lutheran	9514 Johnnycake Ridge

1. WOODBURY  
2. BERNWOOD  
3. COUNTRY

A. FRONTIER  
B. BUCKTHORN  
C. YELLOWWOOD



Lake County, Ohio  
Lake County Board of Elections  
September 2011

This map was prepared by the Lake County GIS Department  
Richard J. Kotapish, Director www.lakegis.org  
Lake County assumes no legal responsibility for the information contained on this map.  
Users noting errors or omissions are encouraged to contact the Lake County GIS Department at (440) 350-5943.